

Rural Eco-Model City Obihiro [Obihiro City, Hokkaido]

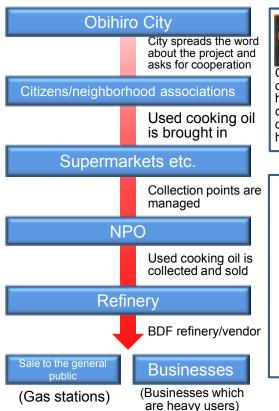
Overview of distinctive initiatives

Model project for recycling used cooking oil from households

By working together to create a setup for recycling and making use of used cooking oil for producing biodiesel fuel (BDF), the citizens, companies and government agencies of Obihiro are not only working to reduce the usage of fossil fuels and reduce the volume of waste products disposed of, but are also ensuring a distributed spread of energy sources in readiness for disasters and other times when the energy supply may be unstable.



■ How the BDF produced from the collected oil is sold









Citizens bring their used cooking oil to the collection points which have been set up with the cooperation of supermarkets and others (Volume collected from households: 62,000L/year)





The NPO takes used cooking oil from the collection points and sells it to the BDF manufacturer as a raw material.

After the BDF is manufactured, it is sold to the public at gas stations, supplied directly to businesses which are heavy users of fuel, and used as fuel for cars and fuel for heating appliances.

■ How BDF is used



Used as heating fuel and fuel for vehicles

B5 light oil, comprising light oil with a blend of 5% biodiesel fuel (BDF) is used in the motor graders used for snow clearance, for road patrol cars and for chemical fire trucks. B100, a pure biodiesel fuel containing no light oil is used as a heating fuel in some buses and in companies.

Reduces still further the impact on the environment of using public transport

Usage of public transport by elderly people is increasing as a result of the bus passes permitting free travel which have been distributed among citizens aged over 70. The use of B100 in some public buses has helped reduce the environmental impact when elderly people travel away from their homes.



For enabling continuous fuel supply to official car in case



Simple refueling devices for fueling with BDF have been installed at government agencies. This enables vehicles such as fire trucks (and chemical fire trucks), snow-clearing vehicles and road patrol cars to continue to be supplied with fuel even if the supply of fossil fuels is interrupted during disasters. Obihiro hopes that once BDF refueling devices have been set up at government facilities as an initial step, more and more BDF vehicles will be introduced and more BDF refueling devices will be set up by other local governments, with the objective not only of reducing environmental impact but also of distributing energy use over a wider spread of sources.

Overview of the city

- Population: 169,044 people
- Area: 618.94 km²
- Land utilization rate: Agricultural land: 37.8%; residential area: 5.3%; mountain forest: 5.1%
- Main industries: Agriculture

Inquiries:

Environmental city Promotion Section, Citizens' Environmental

Department, Obihiro City, Hokkaido

Officer in charge: Ishiyama

TEL: 0155-65-4135 FAX: 0155-23-0161

E-MAIL: environment@city.obihiro.hokkaido.jp



Eco-Model City Tsukuba: Tsukuba City, Ibaraki

Overview of distinctive initiatives





In order to promote measures involved in reforming people's knowledge, awareness, and lifestyles, citizens, companies, universities/research institutes, and the municipality are coming together in a new collaborative style to implement "All Tsukuba," and aiming toward a low-carbon society that continues with the effective measures resulting from this collaboration, we are devoted to developing human resources through environmental education and the like for the children who will lead the next

Tsukuba Environmental Style Supporters



↑From this year, we launched a point system aimed at individual members

Established in March 2013 as an organization in which everyone can participate readily and freely.

With the motto of "Spontaneous, Fun, Eco Activities!!" we are implementing a variety of events and programs including exchanges on Facebook.

Number of members (as of September 30, 2014): 6,659 individuals/254 businesses

Tsukuba Environmental Style Center (tentative name)

We aim to establish a base for urban environmental education including submitting information on Tsukuba Environmental Style.

As a spot where people can gather and interact, this will be a place to form communities and promote regional cooperation.





ukuba City Eco- Model Action Plan

~Tsukuba Eco Style "SMILe"~

Tsukuba Style Study (next-generation environmental education curriculum)


It is a unique 9-year curriculum for the students in Tsukuba City.

It is designed to let the students go through project studies, which cover eight fields shown in the figure below.

It aims to foster students' next-generation skills.



Hookun Sencho





generation.

Overview of the city

- Population: 221,139 people (as of October 1, 2014)
- Area: 284.07 km²
- Land utilization rate: Farm land: 39.6%; residential area: 21.1%; mountain forest/wilderness: 19.4%; hybrid land: 5.8%; other: 14.1%
- · Main Industries: Research and development, service industry

Inquiries:

Smart City Promotion Division International Strategic Zone Promotion Department, Tsukuba City, Ibaraki Prefecture TEL: 029-883-1111 (main)

E-MAIL: igp010@info.tsukuba.ibaraki.jp



Eco-Model City Chiyoda [Chiyoda City, Tokyo]

Overview of distinctive initiatives

Chiyoda City Community Cycle Project Demonstration Experiment —Promoting the transition to a low-carbon society in local transportation

In FY2014, Chiyoda City, working together with the Eco-Model City initiative, started a demonstration experiment for testing an environmentally-friendly bicycle-sharing project (Chiyoda City Community Cycle) with the aim of moving towards a full-scale launch of the project, looking ahead to the hosting of the Tokyo Olympic and Paralympic Games in 2020. (Period of demonstration experiment: October 1, 2014~ March 31, 2017 (Planned))

What is



....?

Known generally as "Chiyoda City Community Cycle," the decision to launch the initiative was based on a popular vote. A number of cycle ports (places where people can borrow and return bicycles) have been set up around the city, so that users can borrow a bicycle from any port, and then hand it back to any port when they are finished.

Chiyoda City hopes to see its citizens and businesses making use of bicycles as an environmentally-friendly transportation mode that emits no CO₂, leading to a higher level of awareness of the environment throughout the city as a whole.

As Tokyo's only Eco-Model City, Chiyoda City has formulated an Action Plan on the environment, rolling out policies across a wide range of areas. Chiyoda City is taking a proactive stance on promoting the environment through the introduction of the "Chiyo-Kuru" initiative; the City also aims to develop its initiatives into full-fledged commercial businesses which look ahead to the Tokyo Olympic and Paralympic Games which will be held in 2020.

1. Environment-friendly

Switching from cars to bicycles reduces CO₂ emissions and helps raise awareness about the environment.



 Raising awareness about the environment





2. Smarter transport

The project helps people move around efficiently and healthily by using bikes for "short trips" and "promoting better health." Popularizing bicycle-sharing will also help to reduce the numbers of bikes left on the roadside.

- Saving time
- Promoting better healthCountering the problem
- the problem of bikes left on the roadside

3. Enjoying Chiyoda City

The system allows people to tour the sightseeing spots of Chiyoda City efficiently, while creating opportunities to visit stores and other venues which are located at distances that might be challenging on foot.



- Revitalizing tourism
- Revitalizing the community



Overview of the city

- Population: 56,545 people (as of October 1, 2014)
- Area: 11. 64 km²
- Land utilization rate: Residential area: 40%; commercial area: 60%
- Main industries: The main industries center on Japan's legal, governmental and judicial institutions. The headquarters of many major companies are concentrated in this city, including financial and trading firms.

Inquiries:

Environment and Global Warming Countermeasures Section, Environment and Safety Division, Chiyoda City, Tokyo

Officer in charge: Kubota, Horikita

TEL: 03-5211-4256 (Energy Countermeasures Group)

FAX: 03-3264-8956

MAIL: kankyou-ondanka@city.chiyoda.lg.jp



Eco-Model City Niigata: Niigata City, Niigata Prefecture

Overview of distinctive initiatives

Preservation and sustainable use of the rural environment

Niigata City is working to build a sustainable low-carbon city which is based on regionally-based recycling of the many different values (food, culture, greenery, natural bounty and energy) which are provided by the rural environment, based on the fundamental concept of preserving the "rural environment" which is a key part of Niigata City's identity.

Growth industries

- ODiscovering potential in the food manufacturing industry
- OEncouraging the development of agricultural corporations and the consolidation of farmlands
- OEncouraging value-added agriculture, such as producing local specialties and functional foodstuffs



Opportunities for employment/activities



- OCreating opportunities to employ elderly people and women
- OUsing agriculture as a way to support the independence of young unemployed people, who are at risk of becoming shut-ins
- OCreating opportunities for people with disabilities to get practical experience in agriculture

Energy

OUsing biomass resources derived from agriculture

- Ouse of recycled leftover food to replenish agricultural land
- OCreating connections between locally-produced biomass and agriculture



Culture, tradition and community bonding



- OCreating regional unity based on the shared goal of agricultural land reclamation
- OCreating a tangible form of community bonding "Traditional arts and crafts, festivals and unique food culture"
- ORipple effect of culture and traditions on the city

How agriculture-derived biomass resources are used

Agriculturederived biomass resources

Rice chaff, rice straw, clippings taken when pruning fruit trees: 10,000 tons/year



Manufacture of agriculture-derived biomass

Chips, briquette Bio-coke Pellets



Used in various domains

Emergency stockpiles for times of disaster Power restoration from

Edenaries Househight traffing

Substitute for coalbased soke in works incherator funcces

Geologicaling Tellina In public hallina

Curbing global warming

Strengthening the local economy and the management of agriculture

Carbon offset credits

Reducing the environmental impact of management work

Sales-derived profits created from increased demand

Reducing CO2 emissions

Carbon-neutral

Reducing the use of fossil fuels

Reducing the environmental impactory of transportation

Disaster prevention countermeasures

Local production of biomass for local consumption

agriculture that helps preserve the environment

Overview of the city

• Population: 805,000 people

• Area: 726.10 km²

• Land utilization rate: Rice paddies: 39.8%; fields 7.7%, residential area: 15.7%; mountain

forest: 5.7, other: 31.7%

 Main industries: Agricultural and food production industry, pulp/paper/processed paper production industry, chemical industry

Inquiries:

Environmental Policy Section, Environmental Division, Niigata City,

Niigata Prefecture

Officer in charge: Kinjo, Koizumi

TEL: 025-226-1363 FAX: 025-230-0467

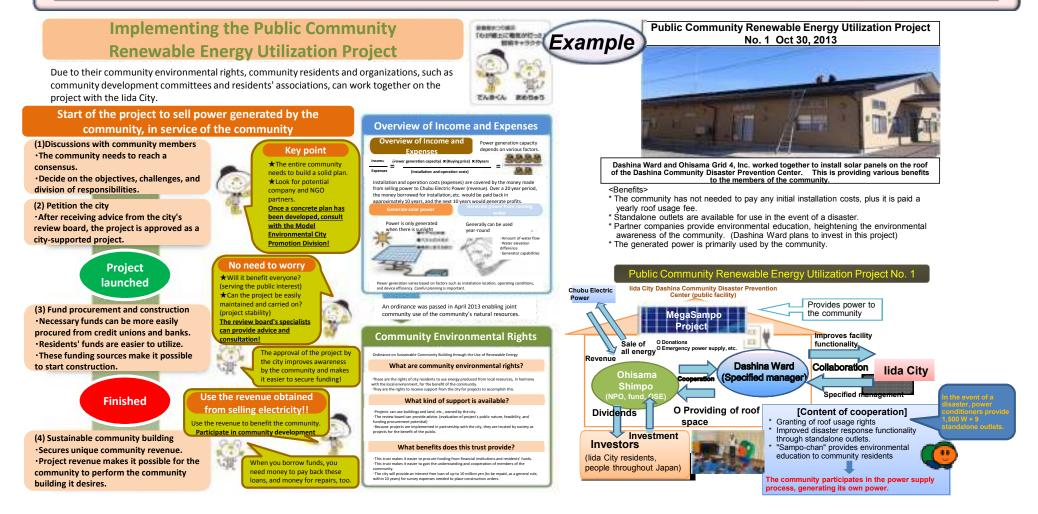
MAIL: kansei@city.niigata.lg.jp



Eco-Model City lida: lida City, Nagano

Overview of distinctive initiatives

Using city ordinances and community cooperation to produce power, returning profits to the community!



Overview of the city

- Population: 104,950 people (as of September 2014)
- Area: 658.73 km²
- Main industries: Manufacturing industry (electronics, machinery, precision machinery), tourism, agriculture. In recent years, the city has been focusing on the development of its aerospace industry.

Inquiries:

Eco-Model City Promotion Division, Global Warming Countermeasure Task Force, Iida City, Nagano Prefecture Officer in charge: Ariyoshi

TEL: 0265-22-4511 FAX: 0265-22-4673

E-MAIL: ic3760@city.iida.nagano.jp



Eco-Model City Mitake [Mitake Town, Gifu]

Overview of distinctive initiatives

Introducing renewable energy into public facilities —Aiming to prepare for disasters, create a low-carbon society and secure the local energy supply

Abandoned lignite mines are scattered all over the fields surrounding the city, and major damage caused by the subsidence of the ground is anticipated in the event of earthquakes, along with disruption to energy supply infrastructure.

Mitake is therefore working to "build a disaster-proof, low-carbon local community" by promoting the establishment of "Self-Sustained Evacuation Shelters" as town-designated evacuation shelters which, by combining a full range of renewable energy forms, are capable of providing their own energy supply for a certain period of time in the event of disasters which disrupt the energy supply infrastructure.

Image showing how Self-Sustained Evacuation Shelters are set up **♦**LED lighting ◆Solar power generation ◆Storage batteries ◆Utilization of solar heat Solar power generation system added to the Sansan Juku ◆Fuel cells Water storage tank ◆Utilization of Town-designated woody biomass evacuation shelters (Central evacuation shelter) Town social welfare institutions etc.

Town medical

institutions etc.

Lignite mines in the Mitake area and damage caused by subsidence of the ground —An issue for the community

As a result of the mining of lignite (the lowest grade of coal) in Mitake in the past, abandoned mines are now found underground over a wide area surrounding the town, and land subsidence is now a serious problem facing Mitake.



(Photograph: Damage caused by massive ground subsidence which occurred in October 2010)

Overview of the city

- Population: Approximately 19,000 people
- Area: 56 km²

Other town-designated

evacuation shelters

- Land utilization rate: Forest occupies approximately 60% of the land area
- Main industries: Mitake is working to encourage companies, especially manufacturing companies, to locate in the town by improving access through the opening of the ring road system

Inquiries:

Eco-Model City Promotion Bureau, Mitake Town Hall, Kani District,

Gifu Prefecture

Officer in charge: Kani

TEL: 0574-67-2111 FAX: 0574-67-1999

E-MAIL: eco@town.mitake.lg.jp



Eco-Model City Toyota [Toyota City, Aichi]

Overview of distinctive initiatives

Optimum Use of Energy

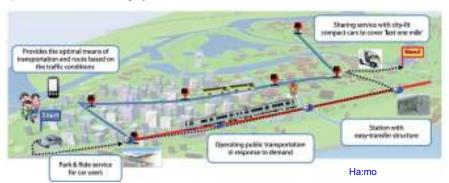
Toyota City aims to create a municipal-level type next-generation low-carbon society, in which energy use for the "physical space of a person's daily existence on the whole" is optimized, with the respective energy use within the "home", for "transit" and at the "destination" optimized at the same time.

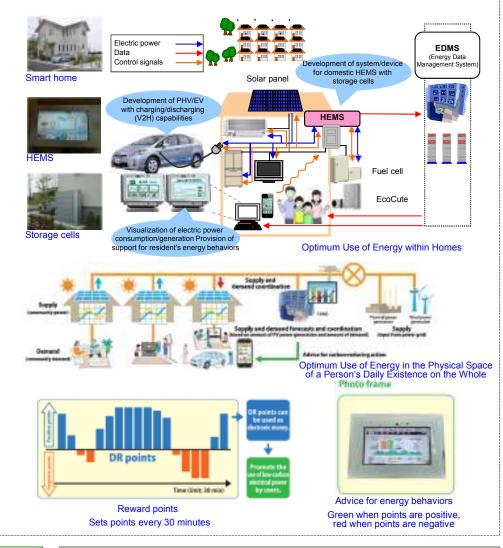
For the case of the *home*, demonstration trials are in progress in 67 smart homes, where solar power generation, energy-saving home appliances and storage cells mounted in next-generation automobiles etc. are integrated and managed through the HEMS (Home Energy Management System). In addition to that, for the case of the "physical space of a person's daily existence on the whole", the initiative promotes energy "locally produced and locally consumed" by linking EDMS (Energy Data Management System) and HEMS. Specifically, by predicting the electric power generated from solar power (supply) as well as that required in the region (demand), and through reward points and advice for energy behaviors, concentrated electric power use will be avoided, thus keeping the carbon footprint of electric power generation for the whole region low.

Create a low-carbon transport system

Having developed itself into an "automotive city", Toyota City is leveraging on its strength as such, creating a low-carbon transport system by promoting, in an integrated manner, the deployment of a next-generation mobility system, improvements in public transportation and provision of new routing information using Intelligent Transport Systems (ITS).

Comprising a combination of a car-sharing system -- which utilizes ultra-compact electric vehicles to complement movement between basic public transport like trains and buses and the destination -- and a navigation system that supports low-carbon and seamless transit, "Ha:mo" has begun demonstration trials. As of September 2014, 32 locations in the city have been outfitted with rental points for the car-sharing system.





Overview of the city

Population: 422,181 people (as of October 1, 2014)

Area: 918.47 km²

• Land utilization rate: Forest: 68%; agricultural land: 8%; residential area: 7%

Main industries: automotive and agriculture

Inquiries:

Eco-Model City Promotion Section, Planning and Policies Division,

Toyota City, Aichi Prefecture

TEL: 0565-34-6982 FAX: 0565-34-6993 E-MAIL: hybrid-city@city.toyota.aichi.jp



Eco-Model City Kyoto [Kyoto City, Kyoto]

Overview of distinctive initiatives

Environmental Training Program "Eco-Life Challenge for Children"

Kyoto City is running the "Eco-Life Challenge for Children" program in which children, who are bearers of the future, make use of the "Environmental Housekeeping Book for Children" to re-examine their lifestyles together with their family, learn about environmentally-conscious living (Eco-Life) and carry out in practice their learnings. The program began in 2005 under the cooperation of the Board of Education, volunteers and NPOs in the city. Since 2010, the program has been conducted in all municipal elementary schools.

Preparatory Lesson before Eco-Life Practice (before summer and winter vacations)



Eco-Life Practice with Family and Friends (during summer and winter vacations)



Integrated Lesson after Eco-Life Practice (after summer and winter vacations)





Courtesy call by children from Malaysia

With the cooperation of Kyoto City, the Iskandar Regional Development Authority in Malaysia has developed a training program modeled after "Eco-Life Challenge" since 2012. The program was introduced in 23 schools in 2013 and 80 schools in 2014. A contest was held in November 2014 to select the best-performing school out of the 80 schools. In 2015, the program will be extended to all 198 schools in the region.

We will explain the global warming issue plainly and simply such that even children can follow!

After Eco-Life practice, everyone shares their experiences and thoughts, and presents their target for Eco-Life!



Overview of the city

- Population: 1.469 million
- Area: 827.9 km²
- Land utilization rate: mountains and forests (63.6%), residential (24.1%), agricultural (8.7%), others (3.6%)
- Main industries: tourism and conventions, traditional, manufacturing (machinery and tool etc.)

Inquiries:

Global Environment Policy Office, Environment Policy Bureau, City of Kyoto

Officer in charge for Project Promotion: 075-222-4555



Eco-Model City Sakai [Sakai City, Osaka]

Overview of distinctive initiatives

Harumidai Eco Model Town Project

■ Description of the project ■

The aim of the project is to build a model eco-town with superb environmental performance including "Net Zero Energy Houses (ZEHs)" through making efficient use of a vacant elementary school lot (public asset)



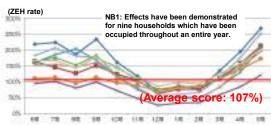
May 2011: City starts calling for applications from businesses March 2013: Subdivision process starts

Fitting out all households with devices that enable a ZEH rate of over 100%

We have equipped all houses with solar power generation systems, lithium-ion storage batteries, high-efficiency water heaters/household fuel cells, HEMS, LED lighting and external power outlets for charging up electric vehicles.

All houses have been awarded Rank S in the Comprehensive Assessment System for Building Environmental Efficiency (CASBEE) assessment tool.

■ Demonstration of effects~ZEH rate month by month~



Although the ZEH rate for the houses varied according to the season and from household to household, it exceeded 100% for almost all houses throughout the year, with an average ZEH rate of 107% across all nine households when the effects were demonstrated.



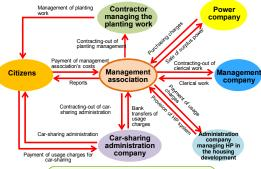
■ Initiatives for building a sustainable city

Setting up management associations for the management of housing developments
Citizen-led, independent management of neighborhoods (housing developments) is helping to maintain a pleasant living environment and create a new kind of urban value in the city.



Solar power generation system (17.1 kW) above a regulation reservoir (in the communal space)

The money earned from selling surplus power generated by the solar power generation system in the communal space and from the car-sharing usage charges is used as the financial resources for running the scheme; the system therefore helps to create an independent, citizen-led local community, while the Assembly Hall also functions as a disaster prevention center. Through this setup, Sakai City has not only helped build a low-carbon city but has also created a new kind of value in the form of a sustainable city that is resilient in the face of disaster.



Schematic diagram showing how the independent, citizen-led city management process works

■ Building a city that is resilient in the

face of disaster ■

How the Assembly Hall functions as a disaster prevention center Solar power generation, high-volume storage battery installation, V2H etc. High-volume rainwater storage tank for ensuring a supply of water for daily use Stockpile of emergency food supplies Kamado bench/toilet bench installation



Overview of the city

Population: 840,016 people (as of October 1, 2014)

Area: 149.99 km²

 Land utilization rate: Residential area: 54.6%; Area for agricultural use: 10.6% Mountain forest: 3.0%; Other: 31.8%

Main industries: Manufacturing industry





Inquiries:

Environmental Policy Division, Environmental City Promotion Department, Environment Bureau, Sakai City Officer in charge: Hamada, Ida, Imayasu TEL: 072-228-3982 FAX: 072-228-7063

E-mail: kansei@city.sakai.lg.jp



Eco-Model City Amagasaki [Amagasaki City, Hyogo]

Overview of distinctive initiatives



Environmental learning and activity hub

Amagasaki Open College of the **Environment**



Environment library with about 2.000 books

What is Amagasaki Open College of the Environment?

It is a place for those who love Amagaski and think about the environment to meet up and learn how to create opportunities for implementation.

Educational activities concerning the environment are held there as the city's hub for environmental learning and activities.

The Amagasaki Open College of the Environment NPO comprised of public, private, academic and administrative bodies carries out office duties commissioned by the municipal government.



Aquatic biology survey (Mogawa river, Amagasaki)

Main activities

Hold seminars and events related to the environment, support residents' environmental activities (e.g. provision of subsidies), lending of books from the environment library and environmental learning support items, publication of the environmental news magazine, "Amagasuki Tsushin," and others.

> URL: http://www001.upp.sonet.ne.jp/aoce/



Amagasaki Open College of the Environment

Overview of the city

· Population: 447,466 people

· Area: 50.27 km²

· Land utilization rate: Industrial area: 1/3; exclusive residential area 1/3; commercial area:

1/3

· Main industry: Manufacturing industry

Inquiries:

Environment Planning Section, Environment department, Economy and environment bureau, Amagasaki city, Hyogo Prefecture

Officer in charge: Kitagawa

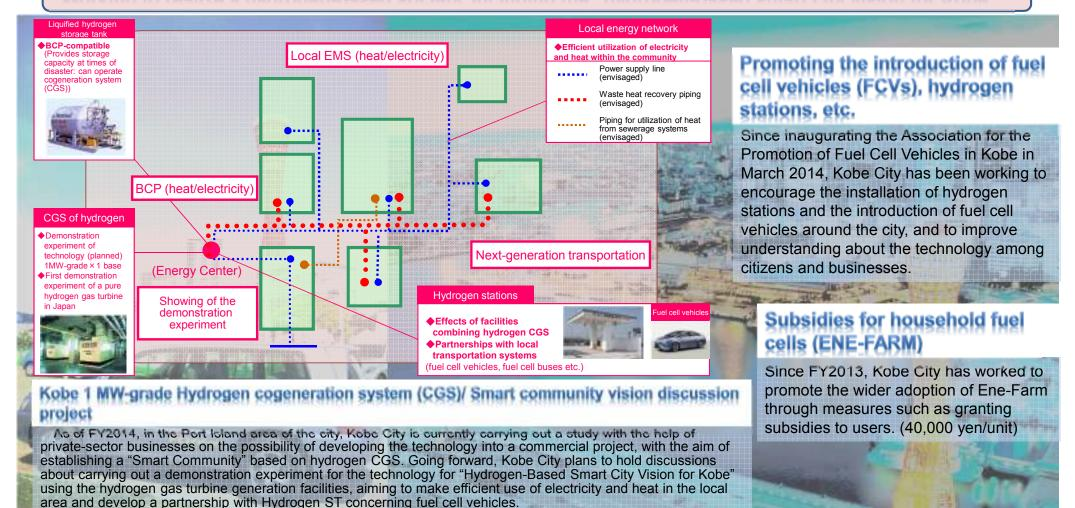
TEL: 06-6489-6301 FAX: 06-6489-6300 E-MAIL: ama-kankyo-sozo@city.amagasaki.lg.jp



Eco-Model City Kobe [Kobe City, Hyogo]

Overview of distinctive initiatives

Working to realize a hydrogen-based society, including the "hydrogen-based smart city vision for Kobe."



Overview of the city

Population: 1,538,000 people

Area: 553.12 km²

Land utilization rate: Urbanization-designated area: 37%; urbanization-control area: 63%

• Main industries: Manufacturing industry, service industry, fashion industry etc.

Inquiries:

Environmentally Friendly City Promotion Office, Resource Recycling Department, Environment Bureau, Kobe City

Officer in charge: Kaneko, Yagi

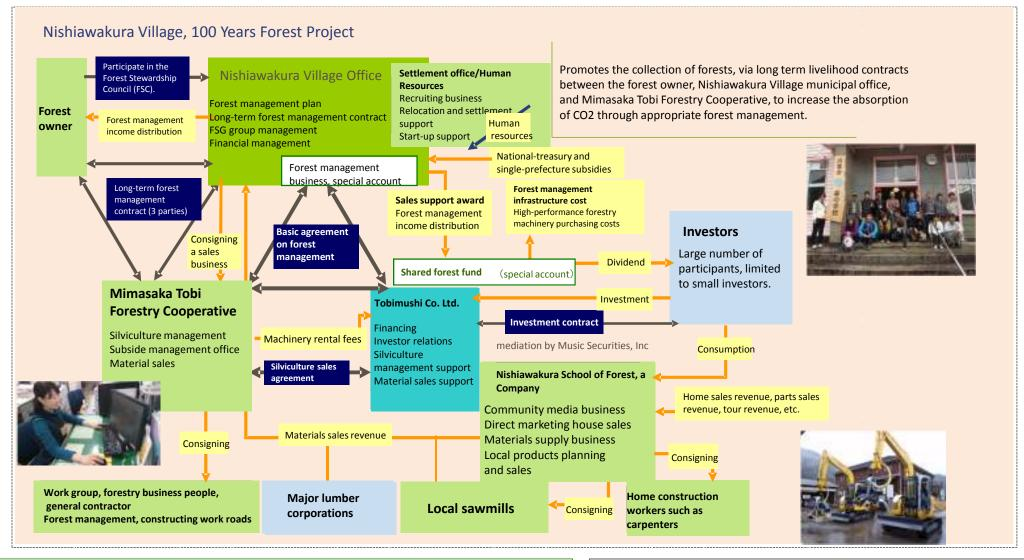
TEL: 078-322-5283

E-MAIL: kankyokoken@office.city.kobe.lg.jp



Eco-Model City Nishiawakura [Nishiawakura Village, Okayama]

Overview of Characteristic Efforts



Overview of the City

- Population: 1,538 people
- Area: 57.93 km²
- Land utilization rate: Forest: 95%; Agricultural land, Residential land and others: 5%
- Main industries: Forestry, Tourism

Contact

Eco-Model City Promotion Team, Industry and Tourism Section,

Nishiawakura village

Officer in charge: Ueyama, Shirohata

TEL: 0868-79-2111

E-MAIL: ta-ueyama@vill.nishiawakura.lg.jp;



Eco-Model City Matsuyama: Matsuyama City, Ehime

Overview of distinctive initiatives

"World-Class Eco-Model City Matsuyama", Sustaining both the environment and the economy

Matsuyama Sunshine Project



Inspection of the solar power system installed on the elementary school

Signed agreement with NPO running the Freiburg environmental learning facilities



Reduce global warming, generate new industry

Smart Community



Diagram or commercialization feasibility survey



Energy management

Create a compact city that is enjoyable to walk around



Field test development of comfortable walking space and good cycling environment

Promote development of low carbon city, e.g. with Land readjustment around Matsuyama



Attract customers and residents, compact

Implement regional circulation system



Promote recycling, e.g. of used clothes and cooking oil ways (build a community that is kind to disabled individuals and

Sale of used furniture



Subsidize cost for purchasing raw waste treatment containers

Recycling society symbiotic with nature

Inquiries:

Overview of the city

Building a sustainable low carbon society

·Population: 516,280 people (as of September 1, 2014)

· Area: 429.06 km²

· Land utilization rate: Mountain forest: 39%; farm land: 36%, residential area: 21%

· Main industries: Tertiary sector, e.g. wholesale/retail, service industry, restaurant/lodging

Environmental Business Promotion Section, Environmental Department

Matsuyama City, Ehime Prefecture Officer in charge: Tsuchitani

TEL: 089-948-6960 FAX: 089-934-1861 E-MAIL: kankvoui@citv.matsuvama.ehime.ip URL: http://www.citv.matsuvama.ehime.ip/





Eco-Model City Yusuhara [Yusuhara Town, Kochi]

Overview of distinctive initiatives

Yusuhara Town, Kochi Prefecture - Initiatives of a Town at the Shimanto River Headstream

Low-carbon community development for a depopulated municipal among the mountains

Amid growing interest in renewable energy in the wake of the nuclear accident, attention in now on the Yusuhara Eco-Model City in Kochi Prefecture.

- Selected as "Eco-Model City" in January, 2009
- *Eco-Model City: In order to show in a straightforward manner what a low-carbon society should look like exactly the kind of society Japan should be in the future cities that will undertake the ambitious challenge of spearheading deep cutbacks in greenhouse gas are selected as "Eco-Model Cities," and will work towards this goal with the support of the relevant government ministries and agencies.
- Efforts are underway to develop a low-carbon community that is safe to natural life forms, through initiatives utilizing environmentally-friendly energy from forests, water, wind and light etc.

high schools in the day and

street lights at night

Targets

- •70% reduction in greenhouse gas emissions and 4.3 times increase in greenhouse gas uptake by 2050 (compared to 1990)
- Energy self-sufficiency rate exceeding 100% through the use of local resources

Yusuhara Town, Kochi Prefecture Population 3,677 (end of October, 2014) 91% of the town is forest

Best combination of renewable energy sources and the 2 cycles

Best co	est combination of renewable energy sources and the 2 cycles					
light	Solar-power generating facilities subsidy of JPY 200,000 per kilowatt	Revenue from sales of electric power	Do	omestic uptake rate about 7.6%		
wind	Wind-power generating facilities 600 kW x 2 units	Cycle I	JI	e from sales of electric power PY 58,500,000 per year ization rate of about 30%)		
forests (biomass)	who had their forests thinned (ended in year 2010)	Forest Local pelletizing plants		O2 sinks: 6,900 ha r 2001 to 2013 fiscal)		
forests	Subsidy of 25% for installation of pellet stoves (capped at a maximum)	Pellet stoves	Pel	llet stoves x 10 units		
geoth	230 kW worth of energy to municipality by compressing and heating undergroun			6 reduction in energy osts to keep water mperatures at 30°C		
			Elec	tricity used for junior		

The 2 Cycles:

water

Cycle I. Utilize part of the revenue from sales of wind-generated electric power to promote the use of facilities and equipment for CO₂ emission reduction (solar power, pellet stoves), as well as to maintain CO₂ sinks (forest maintenance)

Cycle II. Manufacture pellets locally by using thinning wood from forests, which make up 90% of the town area.

The pellets produced are used as fuel for pellet stoves etc.

Installation of 53 kW small scale hydropower

Progress

O Making steady progress towards our goal.

	1990 (base year)	2010	2050 (target year)
CO2 emissions	23,634 tons	▲10%	▲ 70%
Wind-power generation	_	600 kW x 2 units	1,000 kW x 40
CO2 uptake	16,200 tons	67,500 tons	70,200 tons (4.3 times)
CO2 sinks	_	6,409 ha*	12,000 ha
Energy self-sufficiency rate	_	28.6%	100%

*Cumulative total from fiscal 2001 to 2010

Factors to Success – Yusuhara's Strengths

- O Proper use of local resources (rich in local resources).
- System in place to tie revenue from sales of wind-generated electric power to the proliferation of solar and biomass energy.
- Attitude and awareness to address the issue as a town (a high level of innate environmental awareness)


Residents and businesses encouraged to act on their own initiative.

Changes Post-March 11 - Road to Yusuhara

- Sharp increase in the number of study trips to the region; commercialization of study trip by Japan Tourist Bureau (JTB) and Association of Commerce and Industry.
- While the town's initiatives themselves have not changed significantly, the increase in number of study trips and public attention have added to our confidence.
- To develop and deploy the Yusuhara model in other regions, it is crucial to reconsider the local resources available as well as to transform residents' mindset and encourage resident involvement.



people



money

Note: Number of visitors handled by Yusuhara Town (private and individual visitors are not included)

Overview of the city

- Population: 3,977 people (as of October 31, 2014)
- Area: 236.51 km²
- Land utilization rate: Forest: 91%; rice paddies: 0.7%; fields: 0.6%
- · Main industries: Forestry, construction industry

Inquiries:

Eco-Model City Promotion Office, Environment Section, Yusuhara

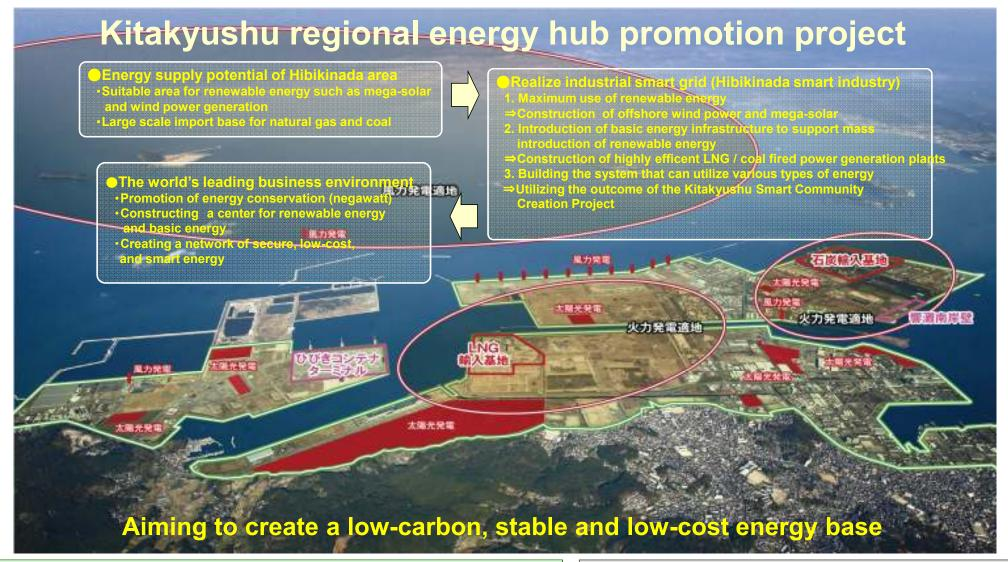
Town, Kochi Prefecture Officer in charge: Nasu

TEL: 0889-65-1251 FAX: 0889-40-2010 E-MAIL: t-nasu@town.yusuhara.kochi.jp



Eco-Model city Kitakyushu [City of Kitakyushu, Fukuoka]

Overview of a characteristic project



Overview of the city

- Population: 963,259 as of October 2014.
- Area size: 489.56km
- Land use: Forest (42.7%), Residential land (14.0%), Industrial land (7.0%), Agricultural land (6.0%), Commercial land (3.2%), etc.
- Main industries: Manufacturing industry, Supporting industry, Automotive industry, Electronic components and devices industry, Environment and energy industry, etc.

Contact

Policy Co-odination Division, General Affairs and Planning Bureau Contact Nobuyuki SASAKI (Mr.)
Tel.+81-93-582-2156 Fax.+81-93-582-2176
E-mail. nobuyuki sasaki01@city.kitakyushu.lg.jp



Eco-Model City Minamata [Minamata City, Kumamoto]

Overview of distinctive initiatives

Moyai naoshi

About Moyai naoshi

With contamination unequaled throughout the world, Minamata City suffered Minamata disease. Fierce confrontations occur, as the perpetrators and victims live in the same area, and the discussion between the opposing sides has ceased for quite a while. In overcoming such mistakes, realizing that "confrontation doesn't produce anything," however, the government, citizens, and victims are gathering dialog and events, acting to rehabilitate Minamata.

* The *moyai* in *Moyai naoshi* refers to connecting ships, or working together to do something. The dialogue and collaborative efforts to face the challenges of the Minamata disease that ruptured relations among the people of Minamata and between the nature and the people are called *moyai naoshi*.

Fire Festival

The Fire Festival is a ceremony by citizens where the citizens pray for all who have fallen victim to the Minamata disease as they convey the importance of the environment to future generations in conjunction with *moyai naoshi* and regional revitalization.

The Festival started in 1994, obtaining and proceeding with the cooperation of numerous volunteers, from planning to managing implementation. As an event with fire symbolizing prayers for the victims of Minamata disease, this is a solemn ceremony in which many people pray for the victims. It is also environmentally friendly, with more than a thousand *nanohana akari* candles made with recycled glass from bottles sorted by citizens filled with reused cooking oil throughout the venue.





Collecting and sorting garbage

Minamata has implemented thorough sorting since 1993 - primarily by citizens - in order to achieve household recycling. Recycling stations are set up at some 300 locations for throughout the city for 50 to 100 households each, and residents sorted their recyclables one by one under the guidance of two to three citizen guides on recycling duty with the district Recycling Promotion Committee.

The sorting done once a month cooperatively by residents has revived the local community, and *Scrap Garbage Sessions* as well as *Talking Trash* has become popular.







Overview of the city

- Population: 26,428 people

- Area: 163 km²

- Land utilization rate: Agricultural land: 6.09%, Forested land: 74.65%, Residential: 3.04%

- Main industries: manufacturing, health care and welfare, caregiving

Inquiries:

Eco-Model City Promotion Section, Welfare and Environment Department, Minamata city TEL: 0966-61-1647 FAX: 0966-63-9044 E-mail: ecomodel@city.minamata.lg.jp

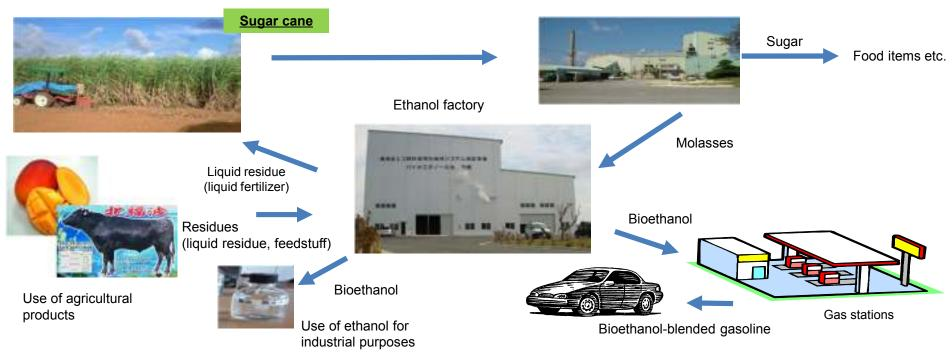


Eco-Model City Miyakojima [Miyakojima City, Okinawa]

Overview of distinctive initiatives

Miyakojima City is working to bring about a recycling-based society through the cascading use of sugar cane, a core commodity on the island; this process involves using bioethanol created using residues left from sugar production as a raw material, and using liquid residues created from ethanol production for replenishment of the soil.

Miyakojima Bioethanol Project



- O Miyakojima City is creating systems which use sugar cane to realize a recycling-based low-carbon society
- OThe city is working to revitalize local industry through the development of value-added products based on sugar cane, which is the island's core industry

Overview of the city

- Population: 55,000 people
- Area: 205 km²
- Land utilization rate: Agricultural area: Forest: Other: 53% 16%: 31%
- Main industries: Agriculture, forestry and fishing; tourism etc.

Inquiries:

Eco-Island Group, Eco-Island Promotion Division, Policy Planning

Department, Miyakojima City, Okinawa Prefecture

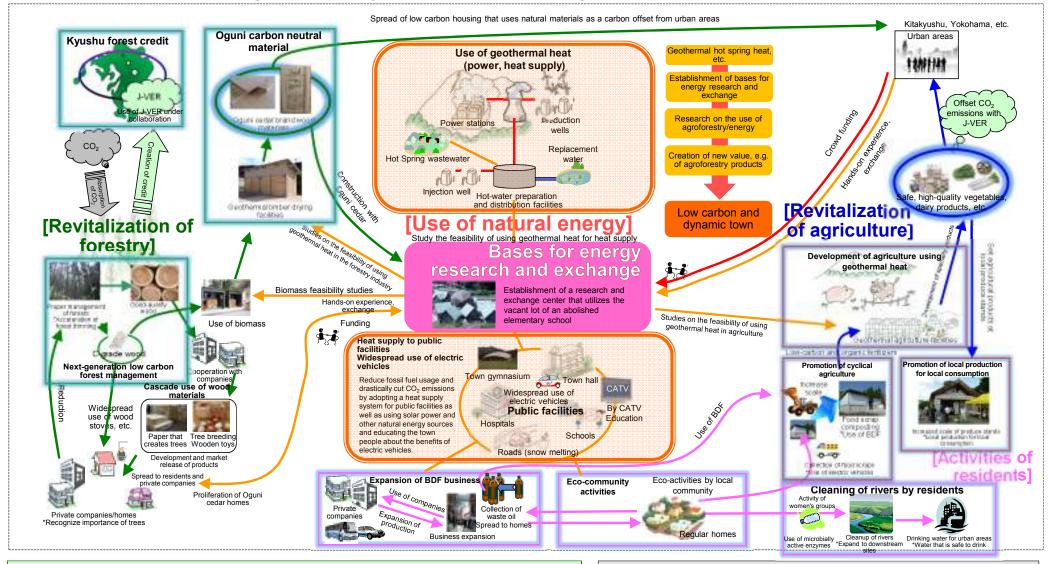
Officer in charge: Yonamine

TEL: 0980-72-3751 FAX: 0980-72-3795 E-MAIL: ts.ecotown@city.miyakojima.lg.jp



Eco-Model City Oguni: Oguni Town, Kumamoto

Vision for agroforestry town that uses geothermal heat and biomass



Overview of the city

•Population: 7,737 people

• Area: 136.72 km²

•Land utilization rate: Mountain forest: 78%; farmland: 12%; residential area: 2%

• Main industries: Agriculture and forestry, tourism

Inquiries:

Eco-Model Development Department, Information Section, Oguni

Town, Aso District, Kumamoto Prefecture

Officer in charge: Matsumoto TEL: 0967-46-2213(751)

FAX: 0967-46-4980



Eco-Model City Niseko [Niseko Town, Hokkaido]

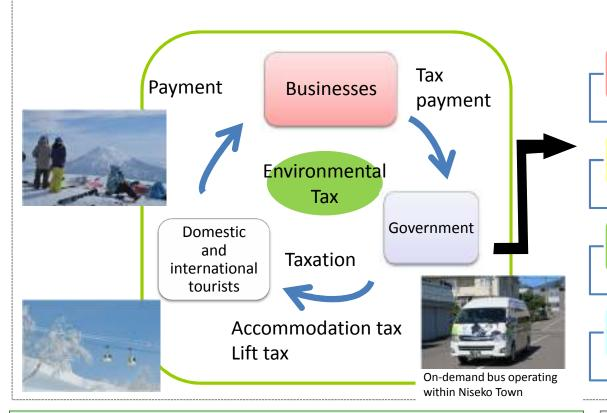
Overview of the Main Initiatives

Niseko is pursuing initiatives that target tourism businesses and tourists in the aim to reduce CO₂ emissions. The tourism sector in Niseko Town accounts for about 40% of Niseko's emissions.

To create "sustainable tourism", the Town is developing footpaths, cycle tourism, and enhancing eco-tours. "Cross-sectoral initiatives between tourism and the environment" include considering special taxes for tourists, support for tourism business initiatives to cut CO₂ emissions, providing information for tourists using an environmental quality system that ranks tourism companies based on their green initiatives, and an eco-point system for tourists in collaboration with the Chamber of Commerce.



Niseko eco-tour where visitors learn about the compost center and other environmental facilities in Niseko Town



Support adopting renewable energy

Support and restrictions for cutting CO₂ emissions

Costs for administration of environmental quality certification system

Use of eco-point system (source of capital)



Quick chargers for electric vehicles at the Kiranoyu hot springs



Eco-point system for tourists and town residents in collaboration with the Chamber of Commerce

Overview of the city

• Population: 4,861 people (end of August, 2014)

• Area: 197.13 km²

• Land utilization rate: mountains and forests: 46.8%; uncultivated plains: 20.2%; farmland: 14.4%; residential area: 1.2%

• Main industries: tourism, agriculture

Inquiries:

Eco-Model City Promotion Office, Planning & Environment Division, Niseko

Town, Hokkaido Officer in charge: Ono

TEL: 0136-44-2121 FAX: 0136-44-3500 E-MAIL: kankyo-e@town.niseko.lg.jp URL: http://www.town.niseko.lg.jp/



Eco-Model City Ikoma (Ikoma City, Nara)

Overview of distinctive initiatives

Promotion of Smart Community

To respond to the coming era of an aging population, development of infrastructure that enriches the lives of the elderlies is planned to be done. Also, to accelerate the inflow of younger generation from outside the city, it is promoted to build a strong base for the richer and the higher quality community which matches the life-stages and the life styles of all the residents. City structure will be redesigned by developing smart communities and renovating existing housings in suburbs, and by concentrating all the urban functions around the train station area starting with building apartments..

Low Carbon Urban Development Project Plan in Kitayamato Sports Ground



*This image path is in the planning stage.

Developing a smart community that private companies can respond in the event of disaster.

- Equip each houses with solar power, fuel cells, storage batteries and HEMS as standard features
- Visualize the energy use throughout the city with TEMS (Town Energy Management System)
- Develop a park in the center of the community with wide range of equipment to respond to disaster, such as an assembly hall with solar power and storage batteries, rainwater harvesting tanks, and the benches which can transform to cooking ovens in the case of emergency.

Overview of the city

• Population: 121,057 people

• Area: 53.18 km²

• Land utilization rate: Mountain forest: 33.1%; residential area: 34.3%; farmland: 24.0%; other: 8.6%

• Main industries: Tertiary sector

Inquiries:

Eco-Model City Promotion Section, Environment and Economy Division, Ikoma City, Nara Prefecture

Officer in charge: Amano

TEL: 0743-74-1111 (ext. 375) FAX: 0743-75-8125

E-MAIL: kansei@city.ikoma.lg.jp